
### Welsh Football Leagues 2022/23







There is one professional division in Wales with the Second tier Divided into FAW Championship Football League North & Midlands Division and South & West Division

- Page 2 Cymru Premier League
- Page 29 Cymru South Division
- Page 52 Cymru North Division



Club Colours *Copyright <u>Historical Football Kits</u> and reproduced by kind permission*. http://www.historicalkits.co.uk

Front Cover – National Stadium

### Aberystwyth Town

Ground - Park Avenue Stadium, Aberystwyth Ceredigion SY23 1PG Main Telephone No: 01970 617 939 Capacity: 2,500 (Seats 1,000) Team Nickname: Seasiders Pitch Size: 110 x 78 yards

#### **Ground Guide**

The main entrance to the ground is approached from a narrow road, with the view of the ground partly obscured by the Arriva Bus Depot on the left hand side. The road opens up into a car park which ends at the riverside with a modern steel footbridge allowing the public an overview of the ground and there is a small red bricked ticket office, with its green painted pitched roof.



Main Stand

The Main Stand is tall and narrow stand is a unique structure in the Welsh Premier League, the raised seating deck of 250 dark green plastic seats contrasts with the white roof and glazed side panels with ABER FC written in black on the gently sloped roof.

This side of the ground also has a number of single storey buildings around its boundary, the club house, tea hut, club shop and a small enclosed training pitch. On the opposite side of the pitch an equally narrow two storey media centre sits on the centre line, with a high platform television gantry beneath a sturdy sloping roof. The far side of this sloped grass verge, leading to a boundary wall and a more narrow landscaped grass verge behind the goal at the Hotel End, whilst to the left is a turnstile and toilet block, and seven rows of 392 uncovered seats, which leads back into the corner of the Town End.

The Town End shares its border with the bus depot, where a modern cantilever stand called the Dias Stand has unrestricted views, and seven rows of 322 seats with ATFC picked out in black. A couple of nice touches to this stand are glazed screen ends and a flagpole on one side proudly showing the welsh dragon bring the ground current seating capacity up to approx 1,000, is one of the biggest in the Premier League.



Media End & Shed End

#### Driving to the Ground



Follow the A487 into the south east side of Aberystwyth, after joining the A4120 continue following the road to the right at the A487 roundabout, then once over the river take a left turn into Boulevard Saint Brieuc. After a mile look for the Arriva Bus Depot on the left hand side, take the narrow lane just past the depot, this leads to the car park and ground entrance by the riverside.



Dias Stand





Take A55 and then take the exit for the A549 Buckley and at the roundabout take the first exit onto the A550 and at the third roundabout take the third exit onto the A5104 and in Corwen take first left then first right and follow this road to the end then turn right onto the A5 just after rug Historic chapel thne at the lights take a left at the lights and then watch for the sign for Dogamedow Camp Site and the B4416.

At the T Junction take a right onto the A470 then at the Foxes bar and Grill Pub take a left and follow the A487 into the north east side of Aberystwyth. Two miles before reaching Aberystwyth Town Centre you will approach the University of Wales buildings, take a left turn into Cefnllan. This will lead out to the A44 junction, you will then need to follow the Heol Y Bont Road over the railway bridge, then at the next roundabout take the road to the right into Boulevard Saint Brieuc. After a mile look for the Arriva Bus Depot on the left hand side, take the narrow lane just past the depot, this leads to the car park and ground entrance by the riverside.

#### **Public Transport**



Train to **Aberystwyth Railway Station** and Park Avenue is a short walk from the train station (and Weatherspoons pub). Whether travelling by train, bus or car, find the train station first. Turn left as if you were coming out of the station and you will find a roundabout with a shell petrol station on it. Turn left here as if you are heading away from Aberystwyth. Walk on for about 200 yards and on the right will find a pay and display car park which leads to the entrance of Park Avenue.



£2.00

# **Airbus UK Broughton**

Ground - The Airfield, Broughton, Nr Chester, CH4 0DR

Capacity: 2,100 (Seats 300) Main Telephone No: 01244 528 317 Team Nickname: Wingmakers





Ground Guide

The Airfield Ground sits next entrance to the large Airbus UK factory in the small town of Broughton. The ground has a modern main stand sits on the pitch centre line with a shallow concrete seating deck holding 6 rows of 300 seats.

This stand on either side has wide flat standing areas and two sets of lightweight easy maintenance floodlights and across the pitch to the factory side of the ground the low modern clubhouse sits on the pitch centre line, with its shallow bungalow style pitched roof overlooked by the tall factory building.



The structure incorporates changing rooms, a bar with and bowling club to one side. There is a single line of blue plastic seats either side of the tunnel, which are bolted to the ground, and these are at least partially covered by the overhang of the building.

The building mirrors the main stand side in exposed flat standing areas, two sets of floodlights, in addition to a pair of dug outs. At the far side of the ground, the Runway End currently has a narrow concrete pathway with a wide and shallow grass verge which leads to the perimeter fencing of the airfield runway.



Main Stand

Driving to the Ground



Follow the A55 and exit at Junction 36a and at the roundabout take the second exit, and at the next go straight on and at the third exit take the first exit into Fairford Road. You will see the floodlights of the ground on the left hand side and the car park is to the left, the stadium lies in front of the Airbus factory entrance gates.



Coming from the South take the M6 to Junction 20 and link onto the M56 and from the West take the M62 to Junction 10 then join the M6 and also come off at Junction 20 and join the M56 to junction 15.

Follow the A55 and exit at Junction 36a and at the roundabout take the second exit, and at the next go straight on and at the third exit take the first exit into Fairford Road. You will see the floodlights of the ground on the left hand side and the car park is to the left, the stadium lies in front of the Airbus factory entrance gates.



Train to **Chester Railway Station** then walk two minutes from the Rail Station and take the **Arriva Cymru 4 Bus** to Airbus and the ground is about 5 minute walk just after the Social Club on Fairfield Road.

Admission

Adults £8 Concessions £5 Under 16's £1,

Programme

£2.00

### Bala Town

Ground - Maes Tegid, Castle Street, Bala, Gwynedd, LL23 7UU Capacity: 3,000 (Seats 504) Main Telephone No: 01678 520348 Team Nickname: The Lakesiders

#### **Ground Guide**

Maes Tigid has to be one of the most pleasant settings to watch a game of football but the ground is only a three minutes walk from the town centre and you approach the ground from a narrow lane.

A large car park leads towards the single storey social club and changing room building and a turnstile leading out into the south-west corner of the ground. In the South of the ground this is essentially a flat expanse of grass and gravel, with a tarmac path surrounding the pitch perimeter fence and there is a small and narrow shelter behind the goal, providing shelter.

At the Castle Street side of the ground is currently a wedge shape area of land, mainly grassed, with a boundary formed by a hedge and this side houses the home and away dug outs as well as a TV, commentary gantry on the pitch centre line.



At north end of the ground also consists of a wedge shape of grass, which slopes up towards Castle Street and this leaves all the facilities on the west side of the ground a large brick build plaque and an array of three separate lightweight prefabricated stands, each with three rows of light blue plastic seats given the grounds combined seating capacity of around 500.

#### Driving to the Ground



Follow the A5 from Llangollen then take the A494 from Corwen towards Bala and continue into the town centre and take a right turn into the narrow Cambrian Terrace just before the White Line Pub and then take the next road immediately to the left into Castle Street and the ground is about 200 yards on the left.

#### From The West:



From Junction 20 on the M6 join the M56 and follow it and when it ends join the A494 and take to Mold then at that junction at the roundabout take the third exit and then take the second left signposted for Nercwys at the end take a right onto the B5104 and at the T-Junction take a right and follow the road to The Willows Junction there take a right then left and at the roundabout continue straight on then take the left fork at Tyn-y-Cefn take a right onto the A5 and then take a left onto the A494 and continue into Bala town centre, and take a left Terrace just before the White Line Pub and then take the next road immediately to the left into Castle Street and the ground is about 200 yards on the left and there is a car park at the ground which holds around 100 cars.

#### **Public Transport**



Train to Raubon Railway Station then X94 or T3 GHA Coaches to the Old Bull Pub, High Street and it's a left into Cambrian Terrace then do a left and right and the ground is at the top of Castle Street.



Colours



Home

Admission

Adults £8, Concessions £4 Under 16's £2,

Programme

£1.50

### **Caernarfon Town**

Ground – The Oval, Oval Road, Caernarfon, Gwynedd LL55 2HT Founded: 1876 Capacity: 3,000 (500 Seated) Nickname: Town



Marcus Street End

The Oval is quite an open ground with portions of open standing areas on three sides. On one side is the small but smart looking Main Stand. This covered all seated stand is free of any supporting pillars and gives good views of the pitch. Sitting astride the halfway line it runs for around a third of the length of the pitch, with flat standing areas on either side. Unusually the team dugouts are not located in front of the Main Stand, but on the opposite side of the ground on the East Side of the ground are largely open standing areas, although one side running up towards the Club Shop in one corner, the standing area is elevated.

At one end is a small covered seated stand, called the Hendre End and although only three rows high and having a number of supporting pillars running across the front of it, it does extend the full width of the pitch with the club buying the seats from this stand came from Shrewsbury Town's old Gay Meadow ground. Opposite at the Marcus Street End is a largely open terrace which has a small basic looking covered area behind the goal.



Main Stand

#### Driving to the Ground



Take the A55 to junction 10 and at the roundabout take the first exit onto A4087 and again take the first exit at the next roundabout straight on at the next roundabout and at the third take the second exit and go straight on when the road divides and then at the park take the second right just before the park and go down the hill into Segintonium Road and at the bottom of the hill you will see the ground take a left into the car park.







Train to **Bangor Railway Station** then walk over to the Bus Station and take the **Arriva Bus in Wales 5 bus** to Caernarfon Bus Station then walk out on to Pool Street and then turn right and walk down for about 10 minutes then take a sharp left into Marcus Street and the entrance to the ground is on the right after 100 yards.







Admission		
Adults £6		
Concessions £3		
Under 16's £1,		

Programme

£1.50

### Cardiff Metropolitan University

Ground: Cyncoed Campus, Cardiff M U, Cyncoed Road, Cardiff CF23 6XD Telephone: 02920 416777 Capacity: 1,620 (Seats 280) Club Nickname: The Archers Year Ground Opened: 2011



#### **Ground Guide**

The Cyncoed Campus Stadium which was built in 2011 and is overlooked by the tall National Indoor Athletics Centre, which runs along one side of the pitch while the team dugouts are also located on this side of the stadium.

Opposite is a small seated stand, which contains just under 300 seats which is only four rows high, it is at least covered and the stand runs for around a three quarters of the length of the pitch and is positioned from the half way line and the stand in the centre cantry platform used for television cameras.

There is open flat standing areas behind the pitch perimeter fence to either side of this seated area with both ends are also open to the elements and consist of narrow tarmacked walkways, which are also used as flat standing areas for spectators.

The team changing rooms are located inside the Athletics Centre and the teams emerge from a doorway next to the club shop and are completed with a set of eight floodlight pylons, four of which run down each side of the pitch.

#### **Driving Directions**

From the East

Leave the M4 at Junction 29 and take the A48 (M) towards Cardiff, then continue onto the A48 and continue and take the slip road leaving the A48, signposted Cardiff East/ Docks/ Llanederyn/ A4232 and at the roundabout, you take the third exit and the second exit at the next roundabout, and after 800 yards you will reach the entrance to the Cyncoed Campus and National Indoor Athletics Centre on your left.





Leave the M4 at Junction 32 and take merge onto Northern Avenue (A470) towards Cardiff City Centre. After travelling along the A470 for two miles, take the left hand lane and at the roundabout take the first exit onto the A48 and follow the A48 for just over two miles until reaching the signpost signposted Cardiff East/ Docks/ Llanederyn/ A4232 and you take the third exit at the roundabout and the second exit at the next roundabout, and after 800 yards you will reach the entrance to the Cyncoed Campus and National Indoor Athletics Centre on your left.



Main Stand

There is a pay and display car park at the campus and If the car park happens to be full, then street parking is available on the housing estate, across the main road from the campus.

#### Public Transport and Walking



Train to Cardiff Central Railway Station then walk over to Custom house Street and take the Cardiff Bus 52 to Outside the Campus then walk to the ground which is a two minute walk away.





Home

Colours



Admission

Adults £8 Concessions £4

Programme

£2.00

### **Connahs Quay Nomads**

Ground - Deeside Stadium Kelsterton Road Connahs Quay CH5 4BR Capacity: 3,500 (Seats 420) Address: Kelsterton Road, Connah's Quay, Flintshire, CH5 4BR Stadium Telephone No: 01244 834546 Team Nickname: The Nomads

#### **Ground Guide**

The Deeside College Stadium is essentially an athletics stadium located next to the A548 coast road around a mile west of Connahs Quay. The ground site can be easily reached by by taking the road leading off the A548.

The grounds only seated spectator accommodation is set back a long way from the pitch because of the athletic track but the view from the Main Stand is actually very good, holding six rows of 420 maroon coloured plastic seats is reached by two wide maroon painted steel stairwells either side of the players pitch side entrance at the front of the stand. The row of 12 floodlights arranged on the front face.



The stand is flanked by a pair of modern floodlights which have the benefit of being level with the front of the stand and not interrupting the view of the pitch from any of the seats.

On the ground in front of the stand spectators can get a standing view of the pitch however this is regarded more as an access walkway, with the roof line of the stand not overhanging enough to be able to provide any cover from the elements.

There is an additional low cover to one side provided shelter for disabled supporters. With the far side of the stadium has a narrow two storey media centre and TV gantry on the pitch centre line flanked by a pair of matching floodlight pylons.

#### Driving to the Ground



Take the M6 and M56 and then follow the A55 South of Chester and then turn off at Junction 33A and head towards Connah's Quay on the B5126. After a couple of miles take a left turn into Ffrord Llanarth then at the end of the junction turn left onto the B5129 Kelsterton Road and then after less than a minute you will see the Dee College signposted, take a left turn into the College Grounds then at the mini roundabout turn left. Then follow the road as it turns sharply to the right.

You will then pass the stadium main stand on your left hand side with entrances to the car parks beyond the stadium on the left and right hand side. The home and away turnstiles for the ground are situated to the left hand side of the Main Stand.

The alternative is just before the border take the the exit for Flint/ Chester/ A548 from A494 and at the roundabout take the third exit onto the A548 and follow it Conahs Quay and at the power Station take the exit and at the mini roundabout take the first left then follow the above.



Follow the A55 till you get to Junction 33 and take the third exit at the roundabout and go straight onto the A5119 Northop Road, then just past the Red Lion then turn left and first left into the B5126 Connahs Quay Road to take you back over the A55 and at the end of the road turn left onto the B5129 Kelsterton Road and the ground is on the left.

#### **Public Transport/Walking**



Train to **Flint Railway Station** then walk out of the main entrance and walk to the Swan Hotel and then take the **Arriva Wales 10A bus or X11 bus** to Deeside College then walk to minutes to the ground on your right. (Deeside Stadium is on the main A548 through Connahs Quay on the right hand side travelling from the direction of Flint, in the grounds of Deeside College).



Main Stand



Adults £8, Concessions £4 Under 16's £2,

#### Programme

£2.00

## **Flint Town United**

Ground - Cae-y-Castell (Castle Park), Marsh Lane Flint CH6 5PJ Tel: 01352730982 Founded: 1886 (Merger of Flint Town and Flint United) Nickname: The Silkmen

#### **Driving to the Ground**



Take the M56 then A494 then take the slip road for the A548 for Flint and Chester and at Desside Park roundabout take the fourth exit onto the A548 and go straight on a the the next three roundabouts and at the fourth take the second exit then just past the school in Flint take the narrow passage at the Ming Sing on the right then first left into Henry Taylor Street and follow the road right then second right into Marsh Lane and the ground is on the right at beside the lifeboat station.



#### **Public Transport**

Train to **Flint Railway Station** then come out of the main entrance and turn left and follow the path up on to Castle Road turn left cross over the railway bridge and just before the bend in the road turn left into marsh Lane and follow it round to the ground it's a 6 minute walk.

Colours



Home



Away

Admission

Adults £6 Concessions £3 Under 16's £1,

Programme

£1.50

### Haverfordwest County

Ground: Conygar Bridge Meadow Stadium Capacity: 2,400 Address: Bridge Meadow Lane, Haverfordwest, Pembrokeshire SA61 2EX Telephone: 01437 769048



#### **Ground Guide**

On one side is the Main Stand is the largest at the ground and is covered and all seated and it runs for around half the length of the pitch and sits astride the half way line, with flat standing areas on either flank.

But it does have a number of supporting pillars running across the front of the stand as well as the bases of two floodlight pylons on both sides, which could impeded your view depending on where you're sitting.



Opposite are two small all seated and covered stands,that are identical in look and size which are separated in the middle, by a taller enclosed structure that serves as a press box and a platform for a TV gantry. Both stands are small side, being only four rows of seating high.

The Town End is dominated by the white coloured buildings of the Club offices, changing rooms and Clubhouse. There is a flat standing area in front of these buildings, as well as a couple of steps of terracing. In one corner of the ground in-between the Town End and Main Stand is an odd-looking structure.

The opposite North End is a small open terrace. Both ends behind each goal have a large area of netting erected right at the front of them to try and prevent balls going out of the ground. There are a set of eight floodlight pylons at the ground, four of which run down each side of the pitch with the ground is overlooked in one corner by St Davids Church just like Everton ground.

#### **Driving to the Ground**

#### From The East & North:

Take the M4 and A48 to Carmarthen then take a left and follow the A40 towards Haverfordwest and after passing the Golf Club on your right you will reach a roundabout, then take the first exit towards the Town Centre (A487).

After passing the Railway Station on your left, you will reach another roundabout where you take the second exit A40 and at the next roundabout take the first exit towards St Davids.

Just past the Morrisons Store take the next right hand turn (there is a circle of stones on one side). At the bottom of this lane, after going around the right hand bend, you will reach the main Club entrance.

#### **Public Transport/Walking**



Train to Haverfordwest Rail Station turn left and walk up the approach roach at the end take a slight left and walk up to the roundabout walk straight till you come to the next roundabout then take a left into Morrison's the road runs around the back to the store and at the end is the ground.

Colours





Admission

Adults £6, Concessions £4 Under 16's £2,

Programme

#### £1.50

## **Newtown AFC**

Ground - Mid Wales Leisure Ground Capacity: 3,000 (Seats 1,300) Address: Latham Park Newtown, Powys, SY16 1EN Main Telephone No: 01686 623 159 Team Nickname: The Robins



#### **Ground Guide**

The stadium is located half a mile to the west of the town centre, and is sandwiched between two housing estates. Entering the ground through the gates at the Park Lane/North End to there is combination of two stands squeezed between the corner post and the pitch centre line.

A low, narrow modern cantilever stand holds 200 blue seats on a single tier. This leads to a wooden turnstile block and a further narrow seated stand with the tv and commentary gantry perched on its roof.

The remaining areas of this, the Police Station side of the ground consist of flat standing areas with a hedge of green providing a pretty borderwhich leads onto the Llanidloes Road end, which is a tree lined flat standing area with an open seated structure behind the goal, backing onto a housing estate.

Park Lane is currently a narrow flat standing area behind the goal, its border also formed by a hedge and this leads to the main stand side of the ground, which has as its backdrop a hill of green pastures.

The 400 seat modern cantilever stand with its roof which seems to be out of proportion to the seating deck beneath with the views from the stand are unobstructed and there is a small gap to the old Main Stand which sits roughly on the pitch centre line. Despite being only two thirds the size of the new stand this low structure holds around the same number of seats, though its low roof only covers the rear few rows of seating. Looking further to the left of this stand is the newest structure in the ground, the 2 storey chalet style executive suite. This leads to two more low structures leading up to the corner post of the Llanidloes Road end, the club offices and the Latham Centre, a 200 capacity function suite.

#### **Driving to the Ground**





Follow the A483 Pool Road towards the town centre and when you get to the traffic lights at St Davids Church on the left, turn right into New Church Street and then turn left just past the United Reform Church into Park Street and take the second right into Park Lane which leads up to the ground entrance and car park.

#### From The West:



Follow the A470 Llanidloes Road towards the town centre where the road merges with the A483, just past this fork junction take a left turn into Park Street, then left again into the narrow Park Lane and this leads to a car park and entrance gate at the northern end of the ground.



Follow the A483 towards Newtown into Dolfor Road and when he road merges with Llanidloes Road on the approach to the town and just past the junction, turn left into Park Street then left again into the narrow Park Lane.



**Public Transport/Walking** 

Train to <u>Newtown Powys</u> then it's a 9 minute walk to the ground walk out straight down the lane to the church which leads on to the main road New Road just before the lights take a left then first left and follow Park Road to the end the ground it just after the police station.



Adults £7, Concessions £4 Under 16's £2,

Programme

£1.50

### Penybont

**Ground:** Bryntirion Park, Llangewydd Road, Bryntirion, Bridgend CF31 4JU **Tel:** 01656 652702 **Capacity:** 1,500 (125 Seated) **Founded:** 2013 (Merger of Bryntrion Athletic and Bridgend Town)

#### Driving to the Ground

### 

Take the M4 to Junction 35 and take the first exit from the east and third exit from the west and take the A473 to Bridgend Ward church roundabout there take the second exit onto the B4622 and take it to the top of Bright Hill and at the top take a left into Llangewydd Road and the ground is on the right across from the football playing fields.



#### Public Transport



Train to Bridgend Railway Station then turn right and walk down Station Hill at the end of the road turn left and walk down the A4061 through the lights and walk over the bridge across the river for those who don't like walking take the local taxi it £4. At the roundabout take the first left up Tondu Road walk up past the church to the next set of lights and take a right where for Porthcawl then take the first right into Pedestrian prescient and then walk up Newcastle Hill (its steep) at the junction go right up the hill.

Then second left into Llangewydd Road up a tight road and steep in climb then take the path and follow this on the main part of the road walk down the hill past the Post Office and then up the hill at the end of the road do a left then right it takes you back on the road or take the path straight in front of you both will take you back on to Llangewydd Road and then up another hill just past the cricket ground on your left the football ground is on your right you cannot miss it. It takes 16 minutes to walk.



Colours





Admission

Adults £7, Concessions £4 Under 16's £2,

£1.50

#### Programme

# **Pontypridd Town**

Ground: Aberaman Park, Cardiff Road Aberaman, Aberdare CF44 6AA Tel: 07702 052486 Capacity: 3,000 (250 Seated) Team Nickname: Dragons Formed: 1992




#### Driving to the Ground

### 

Take the M4 to junction 32 and at the light take the right funnel and at the next set of light take a right onto the A470 then take the first exit at Goytre lower roundabout then straight on at the next roundabout then at Cwmbach take the first exit onto the B4275 follow the road down at the next roundabout take the first exit and the ground is 25 yards on the left.

#### Public Transport/Walking

Train to **Cwmbach Rail Station** then walk up then turn right then rfirst right and walk down the road its 20 minutes



Admission Adults £6, Concessions £3 Under 16's £1,

Programme

£1.00

### **The New Saints**

Ground - Park Hall the Venue, Burma Road, Park Hall, Oswestry, SY11 4AS Telephone: 01691 684 840 Fax: 01691 659553 Capacity: 2,000 (Seats 1,000) Club Nickname: Saints Year Ground Opened: 1993

#### **Ground Guide**

Park Hall, was the former home of Oswestry Town and was an athletics circuit until a few years ago with a small stand on the south side. This stand has now been replaced by a sprawling 2 level complex called The Venue, which consists of a large car park, a bowling alley, and a fitness centre on the top floor, and the football club offices, dressing rooms on the lower floor leading out to pitchside.



Two sides of the ground look out onto a countryside setting, sheltered by a row of trees that once surrounding the oval shape of the athletics circuit and the ground itself does have a perimeter fence, but not of the type you would normally associate at a football ground, as the whole pitch is visible from the football traffic car park at the Burma Road end.



The North and West sides of Park Hall are essentially the same being a narrow strip of flat standing tarmac surrounds the pitch with the remains of the athletics circuit now outside the borders of the ground.

The Venue side of the ground give the impression that Park Hall is a well-developed stadium, but there is a temporary seating structure on the South side with a all seated stand with a canvas roof, with a capacity of just under 300 sits towards the East End and for bigger games then additional temporary seating can be brought in to sit directly in front of the bare wall of the Venue.

The stadium has been improved recently with the opening of a new semi-permanent structure at the East End and this covered all seated stand has a capacity of 500but it only runs for half the width of the pitch ending just behind the goal, but it is hoped that at some point it can be doubled in size to fill the whole end and have corporate hospitality boxes incorporated at the back of it.

#### **Driving to the Ground**

Take the M56 and then take the A495 from Ellesmere, through the village of Whittington. Once over the railway line turn right into Burma Road and the ground is on the right hand side, with the football traffic car park being behind the Burma Road end, on the former athletics circuit.



#### **Public Transport and Walking**

Train to **Gobowen Railway Station** then take the **Aviva Cymru 53 bus** from Stop 5 to Inglis Road walk back down to Burma Road then turn left and walk it up to the venue were reflective jackets as there is only a grass verge up to the ground on a main road!!!

#### Colours



[Type text]

Adults £8, Concessions £4 Under 16's £2,

£2.00

Programme



### FA WALES CBD CYMRU



# Abergavenny Town

Ground – Pen-Y-Pound Stadium, Pen-Y-Pound, Abergavenny NP7 7RN Capacity: 2,000 (150 Seats Founded: 2014 Nickname: The butchers

Driving to the Ground



Take the A40 to Park Road in Abergavenny at Tesco Express there turn right into Pen-Y-Pound then at the light do a left right to stay on Pen-y-Pound and the ground is on the right after about 200 yards.



Main stand

#### Public Transport



Train to Abergavenney Railway Station and walk down to the bottom of Station road do a right and walk up to the bus stop and take Stagecoach South Wales 43 bus to Brecon Road surgery then cross the road and walk straight up Chapel Road and take the path just before the houses and at the end of the road walk straight on into Pen-y-Pound and the ground is 200 yards on the right.

Admission

Adults £6 Concessions £3 Under 16's £1,

£1.50

### Afan Lido

Programme

**Ground** - The Marston Stadium Princess Margaret Way, Aberavon Beach, Port Talbot SA12 6PE

Capacity: 4,000 (Seats 700) Team Nickname: Lido



#### Driving to the Ground



Follow the M4 towards Port Talbot, exit at Junction 38 and go straight on at the first roundabout and take the first exit at the roundabout onto the Harbour Way and go straight on at the next three roundabouts and then at the fourth take the second exit onto Afan Way and second exit and the next roundabout then first left into Victoria Road and second into Hospital Way and then second left into St Puals Way then at the bottom take the last right into Sunnybank and then first into Channel View the car park is in the right after 100 yards



#### Public Transport



Train to **Port Talbot Parkway Railway Station** then a 35 minutes' walk to the ground. Turn left out of the station and walk down Hedios Way at the Roundabout turn left into Water Street walk down to the new development and turn right and follow the road round past Ladbrokes and Cost cutters just after the Hellos Green pub take a left past the church and take the footbridge and it continues you on Victoria Road and then and second into Hospital

Way and then second left into St Puals Way then at the bottom take the last right into Sunnybank and then first into Channel View the ground is 100 yards on the right.

Admission

Adults £6, Concessions £3 Under 16's £1,

Programme

£1.00

### **Ammanford AFC**

Ground – The Manor Ground, Manor Road Ammanford SA18 3AP Telephone: 07749261362 Founded: 1992 Capacity: 1,100 (250Seated) Team Nickname: Ford

#### Driving to the Ground



Ammanford At the end of the M4 (Pontabraham) take exit sign A483 Ammanford for five miles. Turn left at first set of permanent lights for 200 yards to mini roundabout, turn left at roundabout, and turn right after passing seven houses on the right hand side, follow the Lane Road to its end. The Road is called Manor Road and is signposted via brown signs from the traffic lights to The Indoor Bowling Arena



Main Stand

#### **Public Transport**



[Type text]

Train to Swansea Railway Station then walk out and take the X13 First South Wales Bus to Ammanford the bus drops you within three minutes of the ground



Admission

Adults £6, Concessions £3 Under 16's £1,

£1.00

Programme

**Barry Town United** 

Ground: Jenner Park, Barry Road, Barry CF62 9BG Main Telephone No: 07557 665 847 Capacity: 6,000 (Seats 1,000) Team Nickname: United Opened – 1913

**Ground Guide** 

Jenner Park occupies the space of land between Barry's Gladstone Road and Barry Road and has been the setting for the evolution of Barry's senior football club for more than 100 years, as well as hosting athletics, greyhound racing and other attractions over the decades.

Named after the Jenner family who had gifted the land, the ground was built by the Barry football enthusiasts for their representative side to compete at the highest possible level and was completed between the landmark meeting of 1912 and the opening fixture of 1913–14.

Among the most notable Barry matches played at Jenner Park have been European ties, domestic cup finals, major semi-finals and quarter-finals, FA Cup fixtures, televised matches, testimonials, high-scoring thrillers and friendlies against high-profile opposition.



Comprised initially of two wooden stands, popular bank terracing was added in 1923 and floodlights added in the 1940s, allowing Jenner Park to host Wales' first ever floodlit football match between Barry and Newport in 1949–50.



Main Stand

During the 1980s, the local council rebuilt Jenner Park, installing a synthetic running track, a new all-seater stand and improved floodlights. Then, in order to bring Jenner Park up to UEFA standards, a second covered stand was built in the mid-1990s, boosting the seating capacity to 2,500. This 6,000 for the visits was increased to over of Aberdeen and Manchester United in 1996 with the use of temporary bleachers behind each goal.



East Stand & Gladstone Road End

Recent years have seen the addition of a special viewing area for wheelchair users in the grandstand (known colloquially as the 'Old Stand'), accessible via the stadium's Devon Avenue entrance. Most recently, August 2015 saw work undertaken on installing a new, state-of-the-art 3G pitch, completed in October 2015. Wales manager Chris Coleman was on hand for the official opening.

Road Directions



# Take the M4 take junction 33 from the east its third at the roundabout and from the west it first exit onto the A4232 then take the first exit and at the roundabout take the third exit onto the A4050 and go straight on at the mini roundabout and at the next take the first exit for Barry Docks and go on straight through the next roundabout and just before St Richards School take a right into Coldabrook Road East then take the fourth right into Barry Road and the ground is along the road on the left after 600 yards where there is plenty of parking behind the main stand.



Pizza Knight into Barry Road and the ground is ten minutes up the road on the left just walk through the gates to the ground.

Colours

### Wales Football League

RIM MOTORS	
Home	Away

Admission

Programme

Adults £8, Concessions £4 Under 16's £1,

£2.00

### **Briton Ferry Llanswel**

Ground Address: Old Road Ground, Old Road, Briton Ferry, SA11 2HA Capacity: 2,000 (Seats 125) Team Nickname: Ferry Formed: 2009

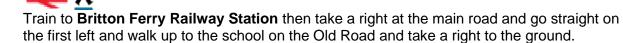


### **Driving to the Ground**



Follow the M4 towards Swansea, exit at Junction 41 and go straight on and follow the A48 for Britton Ferry and at Bagal Roundabout take the second exit then third exit at the next main roundabout onto Neath Road at the light at the church take a right then first left onto Old Road and just before the scholl on the left take a right and there is small parking places if no space park beside the school.

### **Public Transport**



Admission

Adults £6, Concessions £3 Under 16's £1,

Programme

£1.00

### **Carmarthen Town**

Ground - Richmond Park, Priory Street, Carmarthen, SA31 1LR Capacity: 2,300 (Seats 1,000) Address: Priory Street, Carmarthen, SA31 1LR Main Telephone No: 07814 262 656 Team Nickname: Old Gold Ground Opened - 1952



### **Ground Guide**

Richmond Park is located just 5 minutes' walk from the attractive old town centre, and is squeezed in between two car parks, a bowling green, suburban houses and High Street buildings.

Approaching the ground through the car park the rear of the modern main stand called the Clay Shaw Butler Stand is far more impressive on the inside than the outside. The stand has 1,000 seats on a single tier concrete deck, with a cantilever roof offering fine unobstructed views of the pitch.

To the right of this stand, behind the goal at the Priory Street end is a flat standing area alongside the portakabin club shop and tea hut and on the left is the Richmond terrace end, this area of the ground is currently open to the wooden boundary fence, with a row of suburban houses peering over in the distance.

This leaves a combination of structures on the far side of the ground, a number of new single storey buildings form the new study centre leading from the Richmond Terrace End to the pitch centre line, with a two storey white clad clubhouse taking up the space between the centre line and the Priory Street end and this building has a metal stairway leading the first floor social club, with impressive views offered of the ground from the glazed lounge



### **Driving to the Ground**

#### From The North East:



Take the A438 from Hereford and follow it to Llanfroyd and then take the A40 towards Camarthen, then at Abergwili roundabout take the first exit and go down the High Street and then at the next roundabout take the first exit onto Tandary.

Continue down the road it soon becomes Priory Road and just after then end of the white houses and then the green building with a church on your left take a right into the grounds car park.

#### From The East & South



Take the M4 and then at the roundabout join the A48 to the Pensan Roundabout there take the third exit and first exit at the next and then at the railway mini roundabout take the second exit cross Old Carmarthen Bridge in the direction of Carmarthen town and at the traffic lights cross and follow the road to your right up Castle Hill past County Hall and along Spillman Street. And take a left at the church and the Main turnstile is at the bottom of St. Peter's Car Park opposite St. Peter's Church

### Public Transport/Walking



Train to **Rheilffordd - Gorsaf y Brif Linell / Rail Railway Station** and on leaving the station cross Old Carmarthen Bridge in the direction of Carmarthen town and at the traffic lights cross and follow the road to your right up Castle Hill past County Hall and along Spillman Street.

The Main turnstile is at the bottom of St. Peter's Car Park opposite St. Peter's Church with the Clubhouse is situated 200 yards past church.



Adults £8, Concessions £4 Under 16's £2,

Programme

£1.50

### Cambrian and Clydach Vale B & G C

Ground: King George V New Field, Clydach Vale, Tonypandy CF40 2XX Telephone: 07980 558495 Capacity: 2,000 (Seats 125) Team Nickname: C&C

### Wales Football League

#### Formed: 1990





### Driving to the Ground

Take the M4 to junction 34 and take the third exit on to the A4119 and follow the directions to Tonypandy and at the roundabout just outside the town take the first exit for Cwn Clydach and the ground is just past the rugby ground on the left.

#### **Public Transport**

Train to **Tonypandy Railway Station** turn right and walk up to the main road turn right and walk straight across at the roundabout and walk over the bridge then take first right and walk up Dunraven Street up past the coop store up the hill walk straight on at the cross roads through the pedestrian precinct and have some food and a pint in Morgan Gale Bar. Walk on through the precinct and just before the florist take a left up Gilfach Road this is a sharp incline then take the first right into Park Place and walk to the end and take the path onto the main road at the roundabout then take a right walk past the sports centre and the next right after that is the ground it takes 30 minutes but 20 minutes is uphill!!. For those who aren't fit take a taxi to the ground its £5 its downhill back to the station and you can call into the pub on the way back.

Admission

Adults £6, Concessions £3 Under 16's £1,

Programme

£1.00

### **Cwmbran Celtic**

Ground: Celtic Park, Henllys Way Cwmbran NP44 3YS Capacity: 2,000 (Seats 225) Team Nickname: Celtic Formed: 1925



### Driving to the Ground



Take the M4 to junction 26 and at the roundabout take the third exit onto the A4051 at the roundabout just past the running track on the right take a right (Third exit) and take the first right and there is ample parking.



**Public Transport** 

Train to **Newport Railway Station** then walk out onto Queensway and turn left go down to the roundabout and take a left and walk along Upper dock Street to the bus stance and from 17 take the **X24 Phil Ashwood Coaches** to Reedbrook House in St Davids Road then walk back to the roundabout take a right into Tudor Road go straight on at the next roundabout and then first left into Henllys Way and the ground is beside the Cwmbran Stadium.

### Wales Football League



Admission

Adults £6, Concessions £3 Under 16's £1,

#### Programme

£1.00

### **Goytre United**

Ground: Glenhafod Park Stadium, Goytre, Port Talbot SA13 2YP Telephone: 01639 898983 Capacity: 1,000 (Seats 125) Team Nickname: United Formed: 1902

### **Driving to the Ground**



Take the M40 to Junction 40 and at the roundabout take the third exit on to the A4107 and straight on at the next roundabout and at the end take a left into Dyffren Road and continue to the cemetary and then take the first left for the ground and the ground is on the right with ample parking.



Public Transport/Walking



Train to **Port Talbot Railway Station** then walk down to the bus station and from stance 6 take the **Ridgeways of Glamorgan 66 Bus** to Goytre Road at the Cemetery then walk seven minutes and take a left and the ground is up the lane (where reflective clothing when going to this ground).

### Admission

Adults £6, Concessions £3 Under 16's £1,

Programme

£1.00

### Llanelli Town

Ground: Stebonheath Park, Penalt Road, Stebonheath, Llanelli , SA15 1EY Capacity: 3,700 (1,150 Seated) Founded: 1896

### Ground Guide

The ground has been used by the club since 1920 with the stadium has been owned by Llanelli Town Council since 1977. The council undertook major redevelopments of the stadium which included floodlighting, a new 700 seater main stand, new terracing, a function room social club as well as all-weather training facilities for the athletics club and in July 2008, a new open seated stand was built on existing terracing along one side of the ground with about 300 seats.

Around the pitch is a narrow 400 metre running track with four lanes on each straight and it is the narrowest 400m track in the United Kingdom. On 28 February 2006 the stadium hosted an international match between Wales Under-21s and Northern Ireland Under-21s, with the Northern Irish side winning 1-0 and The record attendance at Stebonheath Park is 1,410 for a Welsh Premier League football match between Llanelli and Barry Town on 14 January 2000.



### **Driving to the Ground**



Take the M4 to junction 48 then first exit on to the A4138 and follow this road to Llanelli and at the lights at the Premier Inn take a right in Glyncoed Drive and follow this till you see a sign for the ground on the left take a left and the ground is on the right after 200 yards.



Public Transport

Train to **Swansea Railway Station** then take the First South & Wales bus X11 to Brynotroton Hospital then take a left into James Street and at the crossroads take left into Aban Road to the church there takea right and at the top of the hill takea right into Penualt road and walk down the hill to the ground which is on the left after 100 yards.

Admission

Adults £6, Concessions £4 Under 16's £2,

Programme

£1.50

### Llantwit Major

Ground: The Windmill Ground, Frampton Lane, Llantwit Major CF61 2UZ Telephone: 07795973250 Capacity: 1,100 (250 Seated) Team Nickname: The Maj Formed: 1962



### Driving to the Ground



Take the M4 to junction 34 and at the roundabout take the third exit and after four miles do a right onto the A48 then first left onto the B4268 follow the road to Llantwit Major then at Llantwit roundabout take the first exit then at Frampton Crossroads take the first right (Single track road) after going under the bridge take a right and the ground is on the left.



### Public Transport/Walking



Train to **Liantwit Major Railway Station** then walk up the hill then turn right into Lianmaes Road go under the railway bridge then take a left into Windmill Road up the hill to the ground its 5 minutes from the railway station

Admission

Adults £6, Concessions £3 Under 16's £1,

Programme

£1.00

### **Pontardawe Town**

Ground - Parc Ynysderw, Ffordd Parc Ynysderw, Pontardawe SA8 4EG

Capacity: 1,900 Founded: 1947 Nickname: Town



### Driving to the Ground



Take exit 45 of the M4 and take the fifth exit onto the A4067 and go on straight at the next three roundabouts and at the fourth take the second exit and at the next take the second exit then first exit at the next into Ffordd Parc Ynysderw and at the school roundabout follow the sign for the leisure centre and park at the centre you will see black gates walk through and the ground is the second pitch.



Train to Swansea Railway Station walk across the road to High Street Station and take the First South and West Wales X6 Clipper and take it to Jubilee By Pass Stop and and then cross the road and turn right and walk down to the school and then at the roundabout follow the sign for the leisure centre walk past the centre and you will see black gates go through then and pass the 3g pitch and the ground is just past this.

### Admission

Adults £6 Concessions £3 Under 16's £1,

Programme

£1.50

# Swansea University

Ground: Singleton Park, Sketty Lane, Swansea SA2 8PP Telephone: 01792 295704 Capacity: 1,200 (100 Seated) Team Nickname: Swans Formed: 1967





### Driving to the Ground

Take the M4 to Junction 42 and then take the A483 and follow it into Swansea and then cross the River Tawe and follow the road left and continue to the lights just past the university then take a right onto Sketty Lane and at the next set of lights take a right and there is car parking on the left beside the ground.



Public Transport/Walking



Train to Swansea Railway Station then walk outside and take the Metro 4 bus from first south and West Bus Group to the hospital walk to the end of the road turn walk straight cross the road and you find the entrance to the sports ground in front of you.

Admission

Adults £6, Concessions £3 Under 16's £1,

Programme

£1.00

### **Taffs Well**

**Ground:** Rhiw Dda'r, Parish Road, Taffs Well, Cardiff CF15 7SA (Tel: 02920 811080) **Capacity:** 2,000 (Seats 350) **Nickname**: The Well

**Ground Guide** 

The pitch is surrounded by two stands. One of the stands, The Don James stand is the bigger of the two. Admirably, for this level of football, it offers wheelchair access and symbolizes the ambition and professionalism laid on by the club.



The other stand is a slightly older and smaller stand, which I later learn is lovingly nicknamed "The Shed". "The Shed" is split with half seating and half standing room. It sits slightly further back from the field than its counterpart, and as such is largely empty.



### Driving to the Ground

Take the M4 to Junction 32 and at Coryton roundabout go straight and then take a right onto the A470 and follow it to Castle Cooch then take the sign for A4054 and go straight on at the roundabout and then take the sliproad and at the lights take a right then take the first exit at the mini roundabout and at the end of the road take a right onto Moy Road the ground is on the right after crossing the bridge but park on the side street on the left.



Train to **Taffs Well Railway Station** then walk up the approach take a left on to Cardiff Road then sharp left on to Cemetery Road then first left after the bridge down Forest Road (<u>Wear Reflective Clothing Day & night</u>) walk till the end of the road and take a left the ground is the first gate on the left.

Admission

Adults £6, Concessions £3 Under 16's £1,

£1.00

Programme



**Ground -** Ynys Park Cwmavon Road, Cwmafan, Port Talbot SA12 8RF **Capacity:** 2,000 (250 Seated) **Founded:** 1984 **Nickname:** BGG



#### Driving to the Ground



Take the M40 to junction 40 and then take the third exit onto Tandygroes Street and at eh roundabout take the first exit and then take a left down the hill and at the roundabout continue straight on then first left into Reginald Street and at the end go straight on under the bridge then sharp right into Cwmayon Road with the entrance to the ground on the right after two hundred yards



Train to Port Talbot Parkway Railway Station walk out and then take the first left into Oakwood Lane and at the end do a left and first right into King Street and at the end turn right and at he roundabout walk straight on at the ben take the path left by the river and at the weir cross the bridge and then turn right and the ground is 200 yards on the right

Adults £6 Concessions £3 Under 16's £1,

Programm

£1.50



**Ground –** The Oval, Church Terrace, Ynyshir, Porth. CF39 0ET **Capacity:** 2,000 (150 Seated) **Founded:** 1992 **Nickname:** The buns



#### **Driving to the Ground**



Take the M4 to Junction 32 and then take the first exit then use any lane to turn right onto Northern Avenue A470 and follow it for just under 7 miles and take the take the exit for the A4508 and take the first exit in Port take the third exit and arch Drainage take a right and follow the road left and just past the primary school the entrance to the ground is on the left.



Train to Taffs Well Railway Station cross the road and at the bus stop take the Stagecoach in south Wales 132 gold to Llanwoono Road walk back cross the road and take a left and use the path across the bridge it will take you out at the primary school and then take the first left and take the path to the ground.

Admission

Adults £6 Concessions £3 Under 16's £1,

Programme

£1.50





# **Buckley Town**

Ground – Globe Way Buckley CH7 3LY Telephone: 01244 550289 Capacity: 1,700 (250Seated) Founded: 1977 Nickname: The bucks or Trotters

### Wales Football League



### Driving to the Ground



From the A55, you join the A494 and come off at the Ewloe exit. Then head for Buckley on the B5127 (Liverpool Road), stay on it until you pass the Shell Garage / Ewloe Hall Motors on the right. Take the next left into Globe Way. Pass the two large houses on your right, travel about 400 yards and the Ground is just on the right-hand side – look out for the green fencing and the floodlights.



On match days the club Car Park is reserved for players, officials and club staff but there is ample parking along Globe Way on the roadside outside the ground. Simply park up and walk the short distance to the ground entering via the turnstile block on your right as you enter the ground.



Public Transport

Train to **Chester Railway Station** then walk outside and take the **Arriva in Wales X4 bus** to Mathew Park just after Buckley Services then walk back and take a right and the entrance to the ground is on the right after 100 yards

Admission

Adults £6 Concessions £3 Under 16's £1,

Programme

£1.50

### **Cefn Druids**

Ground - The Rock, Rock Road, Rhosymedre LL14 3YF Telephone: 01978 81028 Capacity: 2,500 (Seats 500) Club Nickname: The Ancients or Druids Year Ground Opened: 2010



### **Ground Guide**

The Rock Stadium which was opened in 2010 is situated in the village of Rhosymedre, it was built near a disused quarry and although there is only one stand at the ground, the pitch sits in the shadow of a sizeable rock face which is located just beyond the ground perimeter on the West Side.

The Main Stand on the East side of the stadium, is a small all seated stand, that is covered and has a capacity of 500 seats. It does not run the full length of the pitch being around a quarter of the length, sitting astride the half way line and on one side of this stand there is a separate large building which houses the Club house and dressing rooms, whilst the other side is empty. The other three sides of the stadium do not have facilities for spectators as such, just a flat pathway around the perimeter of the playing area. The team dugouts are located on the other side the pitch to the Main Stand and dressing rooms and they are situated to either side of a covered elevated platform which is used as a television gantry. The stadium floodlights are spaced four down each side of the ground.

### **Public Transport and Walking**



From the South

Take the M6 or M5 and then join the M54 and then carry on to the A5 and take the A5 northbound towards Wrexham and at the fourth and take the first exit on to the A483, continuing on till the next roundabout where you take the first exit onto the A539 and then first exit at the next roundabout and continue down then take the right signposted Café Mawr and then second right at the top of the hill into Rock Road and after passing the Jolly Masons Arms pub on the right, you will reach the entrance to the ground further up on the left.



Take the M56/A55 onto the A483 for Wrexham and continue on the A483 signposted for Oswestry and about seven miles outside Wrexham you will reach a roundabout where you take the third exit for Llangollen. Go straight on at the next roundabout and then at the next take the first exit onto the B5605 towards Rhosymedre/ Cefn Mawr. After a mile turn right onto the B5096 towards Cefn Mawr and then take the second right into Rock Road and after passing the Jolly Masons Arms pub on the right, you will reach the entrance to the ground further up on the left.



### **Public Transport and Walking**

Train to **Raubon** then walk up to Bridge Street then take the **2A Arriva Midlands** to Wells Road Rhosymedre walk back to the Post Office then take a left up Rock Road and after passing the Jolly Masons Arms pub on the right, you will reach the entrance to the ground further up on the left.



Main Stand

### Wales Football League





Home

Away

Admission

Adults £8 OAP's £4 Under 16's £2

### Programme

£2

# **Chirk AAA**

Ground - Holyhead Road, Chirk LL14 5NA Capacity: 1,000 (150 Seated) Founded: 1876 Nickname: The colliers



### Driving to the Ground



From the M6 junction 16 third exit at the roundabout from the North and first exit onto the A500 and continue to the Cheebrook Junction then take the third exit at the roundabout onto the A51 and at the next roundabout take the second exit and second exit to stay on the A51 and at the end take a right onto the A534 for Wrexham and at the end take a right onto the A49 and then first left to re-join the A534.

Just outside Wrexham at the golf course roundabout take the second exit and go straight on at the next roundabout and at the next take the first exit and join the A483 and at the Hallan Roundabout then take third exit onto the A5 and take the first exit at the next roundabout and the ground is on the right after about a mile with a small car park.

#### **Public Transport**



Train to Wrexham General Railway Station and then take the Trans 21 bus from the bus station to the university and then walk up to the roundabout take a left and walk down to the bus stop opposite B&Q and take the Trans Cymru T12 bus to the football ground and just cross over for the turnstiles.

Admission

Adults £6 Concessions £3 Under 16's £1,

Programme

£1.50



Ground - Llanelian Road, Old Colwyn, Conwy LL29 8UN Telephone: 01492 514680 Capacity: 2,500 (Seats 500) Team Nickname: The Seagulls Year Ground Opened: 1984

### **Ground Guide**

The ground has a capacity of 2,500 with the ground having seating for 250 in the main stand which was built on a former open terrace in 2013. Although only five rows high, it is covered and doesn't have any supporting pillars which is good, however there is the base of a floodlight pylon situated right in front of it, near the half way that could impeded your view.

At the Club Bar End is a small flat open standing area, whilst opposite there is a small covered terrace. This terrace runs for around half the width of the pitch and sits directly behind the goal. It has a number of supporting pillars running across its front and has a good club shop



### **Driving Directions**



Take the M6 to Junction 20 and exit onto the M56 North Wales/ Chester/ Runcorn. Continue onto the By Pass Road/ A494 then continue to follow A494 continue onto A55 (signs for Conwy) and exit at Junction 22 signposted Old Colwyn at end of slip road turn left (Signposted Promenade), go up the hill to the mini roundabout, take the second exit onto Llanelian Road at the Marine Hotel, ground is approx half mile on the right just coming into Old Colwyn.



### **Public Transport/Walking**



It is a 30-minute walk to the ground when you come out of the Colwyn Railway Station walk on to Sea View Road and walk to the top of it turn left into Abergele Road. Keep walking up the road past a car showroom past the shell garage and follow the road around at the High School it bends left and uphill at the mini roundabout go straight on until you get to the next roundabout. Take the second left follow the sign for Old Colwyn this will take you Llanelian Road walk up the hill to old Colwyn before you get to a white portakabin take the lane to you left the ground is in front of you.

Admission

Adults £8 Over 65's/Students £3 Under 16's £3

Programme

£2.00

Where to Drink

At the Ground they have a very well stocked bar if coming from Old Colwyn at 236 Abergate is the Marine Hotel from Colwyn Rail Station it's a walk straight up Sea View Road into Town then left into Abergele Road and walk to the roundabout go straight on and the pub is there going to the ground is back to the roundabout turn left and walk 16 minutes to the ground.

### **Conwy Borough**

Ground – Y Morfa Stadium, Penmaen Road, Conwy, LL32 8HA Telephone: 01492 203243 Capacity: 2,500 Founded: 1967 (Borough United) Nickname: Tangerines



#### **Driving to the Ground**



Take the A55 to junction 17 and at the end of the slip roan take a left and take first left after you cross the railway bridge the ground take a left into Penmaen Road the ground is on the left after 400 yards



Train to **Llandudno Junction Railway Station** then walk out of the station take a left and walk up Ferndale Road and follow it to the bus station and there take the **Arriva in Wales X5 bus** to Cwrt Llewellyn then walk up to the railway bridge and take a right into Penmaen Road the ground is on the left after about 400 yards



**Admission** 

Adults £6 Concessions £3 Under 16's £1,

Programme

£1.50

### Corwen

Ground: War Memorial Ground, Green Lane, Corwen LL21 0DN Capacity: 1,500 (175 Seated) Founded: 1877 Nickname: The Miners

#### **Driving to the Ground**



Take the A55 to junction 36 and take the sign for Pen-oy-ffordd and at the end of the slip way at the roundabout take the second exit for Mold on the A5104 and just under two mile you will come to St John the Baptist roundabout take the first exit onto the A550 and then at the next roundabout take the third exit onto the A5104 and at the end of the road in Pontblyden.

Do a left then first right onto the A5104 after 8 miles at the Crown Inn on the right do a left then right to stay on the A5104 then at the crossroads beside Williams trailers take the left fork for Corwen and continue to the Corwen Leisure Centre there take a right down across the river and when you get to the bowling green take a right down the lane to the ground.



**Public Transport** 



Train Rauben Railway Station then outside take the Lloyds Coaches T3 to Queens Hotel in Corwen take a right and walk down the bowling green and go straight down the lane for the ground.

Admission

Adults £6 Concessions £3 Under 16's £1,

Programme

£1.50

# **Gresford Athletic**

Ground Address - Clappers Lane, Gresford LL12 8PS Capacity: 1,500 (125 Seated) Founded: 1946 Nickname: Athletic



**Driving to the Ground** 

Take the A55 till junction 38 and then follow A483 then take the first exit at the roundabout then just under seven miles take the slip road for A534 for Nantwich then take the first exit at the

roundabout onto B5445 and just past the service station as you enter Gresford take the first right into High Street where you park the car then walk up to the buety salon and turn left down Clappers Lane to the ground.



### **Public Transport**



Train to **Chester Railway Station** then walk a few minutes over to SY4 Stop and then take the **Arriva in Cymru 1 bus** to The Plough Inn in Gresford then walk back and then take a left and the ground is three minutes on the left.

#### Admission

Adults £6 Concessions £3 Under 16's £1,

Programme

### £1.50

### Guilsfield

Ground - Community Centre Ground, Guilsfield, POWYS SY21 9ND Capacity: 2,000 (200 Seated) Founded: 1957 Nickname: The Gulls

**Driving to the Ground** 



North

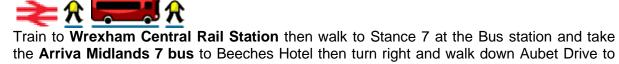
Take the A55 to Wrexham Junction 53 then and then take the A483 to just past four cross then take a right for Arddlean and Guilsfield (B4392) till you get to the cricket ground take a right down the lane and the ground is on the right after 50 yards.



#### South

Take the M5 to Shrewsbury then take the A5 just past Shrewsbury to Bicton Heath roundabout there take the first exit onto the A458 then take a right for Alberbury (B4393) and at the end of the road turn left onto the A458 then take a right for Arddlean and Guilsfield (B4392) till you get to the cricket ground take a right down the lane and the ground is on the right after 50 yards.







**Admission** 


Adults £6 Concessions £3 Under 16's £1,

**Programme** 

£1.50

### **Holyhead Hotspur**

**Ground -** The New Stadium Kingsland Road, Holyhead Anglesey LL65 2YE **Capacity**: 3,000 (600 Seated) **Founded**: 1990 **Nickname**: The Habourmen



### **Driving to the Ground**

Take the A55 to Junction 2 and at the end of the sliproad take a right and go straight on through two roundabouts and The Oval or New Stadium is on the right.



**Public Transport** 

Train to **Holyhead Railway Station** and then walk up to Victoria Road then take a left walk down to the roundabout and take second left into Kingsland Road then straight through the next roundabout and the ground is on the right after 100 yards.

Adults £6 Concessions £3 Admission

### Under 16's £1,

#### £1.50

Programme

### **Holywell Town**

Ground – Hanklyn Ground, Halkyn Road, Holywell CH8 7TZ Capacity: 3,000 (400Seated) Founded: 1881 (Hollwell FC) Nickname: The Wellmen





### **Driving to the Ground**

Take exit 32 on the A55 on to the A5026 and follow it to the town there take a right for the hospital and follow the road and the entrance to the ground will be on the right after about 200 yards.

### Public Transport

Train to **Chester Railway Station** then turn right walk down to Stop R outside the station there take the **11 Arriva Wales bus** to the Bus Station in Holywell then walk straight down Halkyn Road to the church take the first left and the entrance to the ground is on the right after 20 yards.

Admission

Adults £6 Concessions £3 Under 16's £1,

Programme

£1.50

### Llandudno

Ground - Maesdu Park Capacity: 1,100 Address: Builder Street West, Llandudno, LL30 1HH Telephone: 01492 860023 Club Nickname: Seasiders




### **Ground Guide**

Maesdu Park is largely an open ground, you enter the ground at the Clubhouse End and this end of the ground is filled with a number of white coloured buildings that house the Clubhouse, changing rooms and Club offices.

In front of these is a large flat standing area. Opposite at the East end, is a small covered stand, which is situated directly behind the goal and runs for around half the width of the pitch. It has a mixture of covered seating and standing areas. On the North side of the ground, is the largest of the stands. Running from the half way line down to the East End, this covered all seated stand, has only four rows of seats, but at least it free from any supporting pillars.

On the other side of this mast is an unusual looking two storey brick building that houses the stadium announcer and has an executive area. Opposite on the remaining side the team dugouts are situated on either side of the halfway line. Above the dugouts is a scaffold raised platform that serves as a television gantry. Towards the Clubhouse End there is a small all seated covered stand, whilst the other side has a portakabin type structure that also serves as an Executive area, with seating out front.

### Wales Football League



### **Driving to the Ground**



Take the A55 North Wales Expressway that runs along the North Coast of Wales, take the A470 towards Llandudno and go straight on at four roundabouts and at the fifth at the Links Hotel take the first exit into Maesdu Road and then after passing the John Bright School on your right, take the right hand turn into Builders Road West with the entrance to the ground is up on the right.

### **Public Transport/Walking**



Train to **Llandudno Railway Station** turn right out of the station walk down the path then turn right into Builders Street and walk down till the bend at the builders yard turn right in Builders Street West and then take the first left past the bus depot.

### Admission

Adults £7, Concessions £4 Under 16's £2,

Programme

£1.50

### Lanidloes Town

Ground – Victoria Park, 40 Victoria Avenue, Llanidloes SY18 6AS Capacity: 4,000 (300 Seated) Founded: 1875 Nickname: The Daffs

### Wales Football League



#### Driving to the Ground



From the M6 junction 16 third exit at the roundabout from the North onto the A500 and continue to the Cheebrook Junction then take the third exit at the roundabout onto the A51 and at the next roundabout take the second exit and second exit to stay on the A51 and at the end take a right onto the A534 for Wrexham and at the end take a right onto the A49 and then first left to re-join the A534.

Just outside Wrexham at the golf course roundabout take the second exit and go straight on at the next roundabout and at the next take the first exit and join the A483 and follow it to Newton and at the end of the By-pass at the roundabout take the first exit onto the A489 and at Caersws go straight on onto the A470 and at the Hallen Roundabout in Llanidoes take the third exit and the ground is just before the roundabout on the left.

From the south take the M54 of the M6 at Junction 10A then continue onto the A5 go straight on through three roundabout and at the fourth take the first exit onto the B4386 and at the end of the road do a right and then left in Rydd to keep on the B4388 and just before Montgomery Castle take a right onto to Station Road and follow the road left before Caewhole bridge.

At the roundabout take the third exit cross the bridge then turn left and join the A483 and follow it to Newton and at the end of the By-pass at the roundabout take the first exit onto the A489 and at Caersws go straight on onto the A470 and at the Hallen Roundabout in Llanidoes take the third exit and the ground is just before the roundabout on the left.

#### Public Transport



Take the train to Weshpool Railway Station and then take the Celtic Travel X75 bus to the Red Lion pub and the ground is three minutes' walk back to the ground

Admission

Adults £6

Concessions £3 Under 16's £1,

£1.50

### **Mold Alexandria**

Programme

Ground - Alyn Park Denbigh Road Mold Flintshire CH7 1FT Capacity: 2,000 (200Seated) Founded: 1920 (Mold Mission FC) Nickname: Alex

### Driving to the Ground



Take the A55 to junction 33B and take the A494 exit then take a right at the end of the Slip road and at New Brighton roundabout take the first exit and at Wlyfa roundabout take the fourth exit onto Chester Road go straight on at the next roundabout then third exit at Halls roundabout then take the third on the left just past Lidel and go down the lane to the ground with ample parking.



### Public Transport



Train to Chester Railway Station and from outside take the Arriva Wales 4 bus to King Street then it's is first right into Milford Street then at the end take a right and then first left and the ground is in front of you

Admission

Adults £6 Concessions £3 Under 16's £1,

### £1.50

### Programme

### Penrhyncoch

Ground Address – Cae Baker (The Cottage), Main Road, Salem, Penrhyncoch SY23 3EH Telephone - 01970 820115 Capacity: 1,000 (100 Seated) Founded: 1965 Nickname: The Roosters





### **Driving to the Ground**

From the North take junction 15 on the M56 onto the A55 and continue to junction 38 there take the first exit onto the A5 and go straight on at the next two roundabout and then at the four crosses roundabout take the third exit onto the A5 and at the Shrewsbury Road roundabout in Oswestry take the third exit onto the A483 and go straight on at the next two roundabouts and at Welshpool roundabout take the second exit.

Then third exit at the next roundabout onto Severn Road and at the next roundabout take the second exit and then at the Brigands Inn roundabout take the first exit onto the A470 and at the next roundabout take the second exit to join the A489.

Then at the Red Lion pub in Machynlleth take a left and go straight on at the mini roundabout and continue on the A487 and after crossing the bridge leaving Talybont take the third left and then first right (single track) and as you enter the town the ground is on the left so do a left and then right and there is a small parking area for cars.



[Type text]

### **Public Transport**

Page 70

Train to **Aberystwyth Railway Station** then walk a few minutes over to the Bus Station and then take the **526 Mid Wales Bus** to the Village Hall on Main Road then walk five minutes up to the ground which is on the right just before the primary school.

Admission

Adults £6 Concessions £3 Under 16's £1,

Programme

£1.50

### **Porthmadog**

Ground - Y Traeth Porthmadog, Gwynedd LL49 9PP, Telephone - 01766 514 687 Capacity: 3,000 (1,000) Founded: 1884 Nickname: Port



Gibbo92

### **Driving to the Ground**



Take the A55 and then take the sign for the A5104 at junction 35A and take the second exit at the roundabout and then at the next roundabout take the first exit onto the A550 and at Pen-y-ford roundabout take the third exit onto the A5104.

Then at Pontblyddun do a left and right to keep on the A5104 and then at the Crown Hotel (in front of you) do a right and left and then at the lights at Tyn-y-Cefn turn right onto the A5 then at the next set of lights take a left onto the A494 for Bala and after crossing the bridge just entering Bala take a right then at the end of the road take a right onto the A470 and continue on to Minffordd roundabout where you take the second exit and follow the road into

the town and at the Post Office take a right into Snowdon Street and continue over the railway and then under the by-pass and the ground is on the right with good parking area.

#### **Public Transport**

### **₹**

Train to **Porthmadog Railway Station** then walk out of the main building turn left then first left down down Madoc Street then at the shops take a left into Chapel Street then sharp right down Saw Mill walk down to the bottom then turn left into Snowdon Street walk over the level crossing and take the first right up the road to the ground.

Admission

Adults £6 Concessions £3 Under 16's £1,

**Programme** 

£1.50

### Prestatyn Town

Ground - Bastion Gardens Prestatyn Denbighshire LL19 7ES Matchday Telephone - 07753 966805 Capacity: 3,000 (Seats 1,300) Team Nickname: The Robins Ground Opened- 1952



### Ground Guide

Prestatyn moved to their present site in 1969 when their previous ground at the rear of the Central Beach Club (the large public house that can be seen directly opposite the ground) was sold off for development.

Thus the scene remained virtually unchanged until the 1992/3 close season when, after being elected to the Welsh Alliance League as runners-up to St Asaph City, a post and rail was erected around the pitch along with brick built dugouts.

This work was initiated by club stalwart Henry Porter and then chairman Glyn Breeze Jones and part of the labour was carried out by community service offenders. In the mid-1990s old bus shelters were acquired from Prestatyn Town Council after the main bus station in the town centre was modernised and these were put up on the cricket field side of the ground which although something of an eyesore, offered adequate protection from the rain and gave the ground a more `enclosed` feel. In 1995 the committee decided that in-house bar facilities were needed and with the help of a loan from Prestatyn Town Council, the building was extended towards the cricket field and a small bar installed and gave the club its first proper base for meetings.

But the biggest changes came in the summer of 2008 when, having clinched promotion to the Welsh Premier League, the committee and volunteers were left with just eight days to bring the ground up to the required criteria.

The club's original application was due to be heard in March but was deferred until 23 April. The deadline to meet the criteria was 1 May. At the meeting of Denbighshire County Council at Ruthin on the 23rd, the application was heard at 10am and passed through 'on the nod' in record time, by five past ten chairman Tony Thackeray had phoned the good news to the ground and by ten past the workmen were hard at it, digging footings for lights and laying concrete bases for the new seats. In just eight days the floodlights were put up and working, a turnstile block was built, 200 extra seats were installed, a press box went up, the referee's changing accommodation was revamped and the whole ground was tidied up and painted. The then Welsh Premier League Secretary John Deakin came to inspect the work and passed the ground as fit for promotion.

In order to meet the new higher criteria when the Welsh Premier League's format changed to the Super 12 in 2010/11, Prestatyn were required to build further spectator accommodation, improve car parking facilities, provide more hard standing, enlarge the dressing rooms and create more turnstile entrances. The Seasiders carried out ongoing work throughout their inaugural WPL season, paying for it as and when funds allowed. At Christmas 2008, the open seats were covered and in March 2009 a further 60 seats were added and covered which meant Bastion Gardens had the requisite 500 seating capacity to comply with the FAW Domestic Licence. For the big Bank Holiday derby on Easter Monday 2009, the old pay hut which had stood at the clubhouse end was given a makeover and installed at the top of the ground where a new walkway and railing were also added.

In early 2009 plans were submitted to Denbighshire Council for another 500 seat stand behind the top goal and a brick built facility to house the boardroom, club shop, tea bar, a toilet and stores. In spring 2009 the club were awarded a grant of £8,500 towards the cost of installing a concrete panel fence along the whole of the Bastion Gardens side and across the top end of the ever-improving stadium. On 29 July 2009, Denbighshire's planning committee unanimously approved submissions for the new stand - which would also contain a refreshment bar, additional toilets and disabled seating - behind the 'top' goal as well as a combined TV gantry and interview area plus a police control room on the Bastion Gardens side. Coming on the back of earlier approval for the utility building and an extension to the dressing rooms and covered terracing/seating at the Clubhouse end, the Seasiders now had the requisite permission to build all the facilities they needed to meet the Domestic Licence and also the UEFA Licence in due course.

In January 2010 after a two-month delay, the Welsh Grounds Improvements Trust awarded them just short of £32,000 to build a new medical room, extend the dressing rooms to meet

the new criteria, lay down concrete over the grassed areas in front of the clubhouse and build a new TV gantry and police control room. In addition a spacious disabled area was also built which provided covered accommodation for six spectators and their carers if needed, all sited within easy reach of the club's facilities.

### Driving to the Ground



Take the M56 and then follow the A55 towards North Wales, then exit at Junction 31 from East and at the first roundabout take the third exit and go straight on at the next roundabout and from the west take the first exit onto the A5151 and at the Misty Waters roundabout take a the first exit to stay on the A5151 to Dyserth and at the crossroads take a right and at the lights take a right for Prestatyn then continue on the A547 to the town at the Aldi Roundabout take the first exit then follow the road past the railway station and at the crossroads continue on the ground is on the right across from the central beach club pub.

#### **Public Transport**



Train to **Prestatyn Railway Station** is on the North Wales Coast mainline and is well served by trains from the North West, Midlands and London.

On leaving the station, turn left on the footbridge and cross the small car park. Walk between Hedley Interiors and the Royal Victoria pub to the traffic lights ahead. Cross by the Suhail Indian Restaurant (opposite the Territorial Army HQ) you are now in Bastion Road. Take the second right on to Bastion Gardens - the football ground is at the extreme far end of Bastion Gardens, entrance on the left.

Admission

Adults £7, Concessions £4 Under 16's £2,

Programme

£1.50

### **Ruthin Town**

Ground – Park Gardens, Park Road, Ruthin LL15 1PH Capacity: 2,000 (40 Seated) Founded: 1870 (reformed 1950) Nickname: Town



Driving to the Ground

Take the A55 and then take the sign for the A5104 at junction 35A and take the second exit at the roundabout and then at the next roundabout take the first exit onto the A5118 till you

get to the hamlet of Llong there take a left then at the end of the road do a right and then left onto Wrexham Road and at the Mold roundabout take the first exit onto the By-pass.

Take the first exit at the next roundabout and at Ruthin roundabout take the third exit onto Park Road and after cross the river Clywdd take the first right and the entrance to the ground is on the right after 10 yards and just park at the garages and walk through the gap to the ground.



### **Public Transport**



Train to **Wrexham Central Railway Station** then walk out on and turn right and walk up to the Fire Station and then take the **X51 Arriva Cymru bus** to the Ruthin fire Station then cross the road and walk straight up Parc-de-Road and the ground is in front of you.

Admission

Adults £5 Concessions £3 Under 16's £1,

Programme

£1.50